

Saturn Class Summer Term 2024

# <u>Reading</u>

In Saturn class, we enjoy a positive reading environment in which books are enjoyed and shared by all. Pupils are given daily opportunities to listen to stories and read independently with an adult. Every child takes part in Read Write Inc. Guided Reading and Whole Class Guided Reading sessions. Please encourage your child to read at home daily with an adult. Having the opportunity to reread books helps the children develop their fluency and to read with a storyteller's voice. All children have a Home Reading Book pack and will be provided with two reading books to enjoy at home each week. These books are closely matched the Phonics level each child is working at. complete your child's reading log and return books on a Monday to be swapped. You can access further reading eBooks at home through the Oxford Owl eBook (https://www.oxfordowl.co.uk/for-home/find-a-Library book/library-page/). Please ask Miss Cromack if you would like the Class Login.

## **Phonics**

In Saturn Class we follow Read Write Inc to teach Phonics. In Year 1, the children will be introduced to additional Set 3 sounds and preparing for the Year 1 Phonics Screening in June. In Year 2, the children we will be following the Read Write Inc spelling programme. For further information on how to support your child with Read Write Inc Phonics at home, please take a look


at: <a href="https://home.oxfordowl.co.uk/reading/reading-schemes-oxford-levels/read-write-inc-phonics-quide/">https://home.oxfordowl.co.uk/reading/reading-schemes-oxford-levels/read-write-inc-phonics-quide/</a>


In Saturn Class, we enjoy playing games to practise our Phonics learning. We have access to Phonics Play (<a href="https://www.phonicsplay.co.uk/">https://www.phonicsplay.co.uk/</a>) which has lots of fun interactive games and activities that you can enjoy at home. Please ask Miss Cromack if you would like the Class Login.

# **Writing**

## **Our Key Books:**

Mrs Armitage on Wheels and Journey





This term we will be exploring the above books. We will be writing our own adventures with Mrs Armitage, creating fantasy journeys and writing instructions based on our topic 'On the Move'. We will also be looking at the classic poems of Edward Lear including The Owl and the Pussycat.

## <u>Maths</u>

Our maths topics this term will be:

Fractions, Time, Statistics, Measure and Position and Direction.

## <u>Science</u>

## Living Things and their Habitats

- explore and compare the differences between things that are living, dead, and things that have never been alive
- identify that most living things live in habitats to which they are suited and describe how different habitats provide for the basic needs of different kinds of animals and plants, and how they depend on each other

- identify and name a variety of plants and animals in their habitats, including micro-habitats
- describe how animals obtain their food from plants and other animals, using the idea of a simple food chain, and I can identify and name different sources of food

## PΕ

In Summer Term, PE will be on a Monday and a Thursday. We will be doing tennis, rounders, cricket and athletics. Please come in PE kit on Mondays and Thursdays.

# Art

We will be exploring landscapes and using a range of media to create our own artwork. This study will be enhanced by exploring the work of our artist for this term – **Claude Monet**.



# RE

- God What do Christians believe God is like?
- What makes some places sacred to believers?

## **PSHE**

Mental Health and Healthy Lifestyles

## <u>Music</u>

- Pitch and tempo Superheroes
- Timbre and rhythmic patterns Fairy tales

# **Computing**

To Collect – Handling Data

#### DT

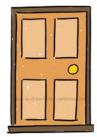
Wheels and Axles - On the Move

## **Topic**

Our provocation this term is:


On Our Doorstep — On the Move


Where will we go?



What will we see?

We will be exploring the following books to support our learning:





# The children will be exploring the following areas:

- The world's seven continents and five oceans
- The four countries and capital cities of the United Kingdom and its surrounding seas
- using simple compass directions (North, South, East and West) and locational and directional language [for example, near and far; left and right], to describe the location of features and routes on a map
- use aerial photographs and plan perspectives to recognise landmarks and basic human and physical features
- devising a simple maps as well as using and constructing basic symbols in a key
- exploring our local area (school, Kirkby Overblow, Harrogate and beyond)
- using simple fieldwork and observational skills to study the geography
  of their school and its grounds and the key human and physical
  features of its surrounding environment

The following grid contains some suggestions of activities your child may like to complete at home to support them with the work we do in class. I would love to see any completed tasks and the children will have an opportunity to share them in class.

| Use a map to find your house, school and other places you are familiar with.   | Learn your address! Can you remember where you live? Where is it close to?                                | Create a map of your journey to school.   |
|--|---|---|
| Create a map of the<br>world using playdoh or<br>globe using papier-<br>mâché. | Design and/or<br>complete a treasure<br>hunt using directional<br>and locational<br>language.             | Visit the library – what<br>books can you find<br>about maps and our<br>local area?                                     |
| Use a map or atlas to find the places that you have been on holiday.           | Create a guide to one of your favourite places  – what are the physical and human features of that place. | Go on a geography hunt – take photographs of all the physical and human features of a place when you are out and about. |

# Useful websites to support learning:

BBC Bitesize:

https://www.bbc.co.uk/bitesize/subjects/zcdqxnb

BBC Teach:

https://www.bbc.co.uk/teach/class-clips-video/geography-ks1--ks2-maps/zdwhpg8

Ordnance Survey:

https://www.ordnancesurvey.co.uk/mapzone/